

## LANDSLIDE SUSCEPTIBILITY MAP

## **MUNICIPALITY OF MALIMONO**

Province of Surigao del Norte

(10k Baseline Data)

## **LEGEND**:

- Municipality
- Barangay
- Health Facility
- / Regional Boundary
- / Provincial Boundary
- / Municipal Boundary
- Shoreline
- River & Creek
- Sink Hole
- Accumulation Zone
- Scarp & Tension Crack
- LANDSLIDE SUSCEPTIBILITY



VERY HIGH
Areas usually with steep to very steep slopes and underlain by
weak materials. Recent landslides, escarpments and tension
cracks are present. Human initiated effects could be an
aggravating factor.

HIGH

Areas usually with steep to very steep slopes and underlain by weak materials. Areas with numerous old and inactive landslides.

MODERATE
Areas with moderately steep slopes. Soil creep and other indications for possible landside occurrence are present.

LOW
Gently sloping areas with no identified landslides. ACCUMULATION ZONE

Areas that could be affected by landslide debris.

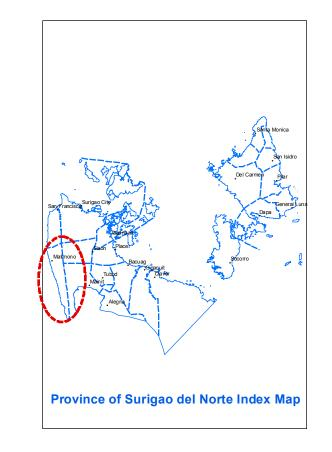
VERY HIGH

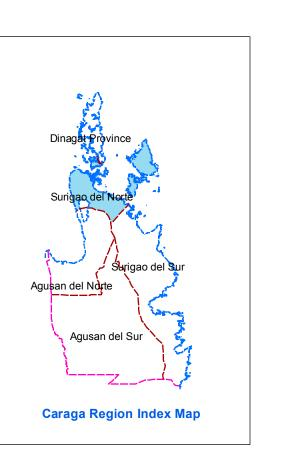
Areas likely to experience flood heights of greater than 2 meters and/or flood duration of more than 3 days. These areas are immediately flooded during heavy rains of several hours; include landforms of topographic lows such as active river channels, abandoned river channels and area along river banks; also prone to flashfloods.

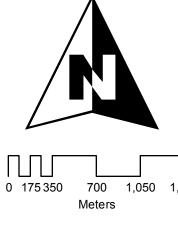
Areas likely to experience flood heights of 1.0 to 2.0 meters and/or flood duration of more than 3 days. These areas are immediately flooded during heavy rains of several hours; include landforms of topographic lows such as active river channels, abandoned river channels and area along river banks; also prone to flashfloods. MODERATE
Areas likely to experience flood heights between 0.5 and 1 meters and/or flood duration of 1 to 3 days. These areas are subject to widespread inundation during prolonged and extensive heavy rainfall or extreme weather condition. Fluvial terraces, alluvial fans, and infilled valleys are areas moderately subjected to flooding.

LOW
Areas likely to experience flood heights of 0.5 meter or less and/or flood duration of less than 1 day. These areas include low hills and gentle slopes. They also have sparse to moderate drainage density.









1:30,000 GCS - Luzon 1911