

LANDSLIDE SUSCEPTIBILITY MAP

MUNICIPALITY OF DEL CARMEN

Province of Surigao del Norte

(10k Baseline Data)

LEGEND:

- Municipality
- Barangay
- ≟ School Daycare Center
- Health Facility
- Proposed Evacuation Regional Boundary
- Provincial Boundary
- / Municipal Boundary
- Shoreline
- River & Creek
- Road Network Sink Hole
- Accumulation Zone Scarp & Tension Crack
- LANDSLIDE SUSCEPTIBILITY

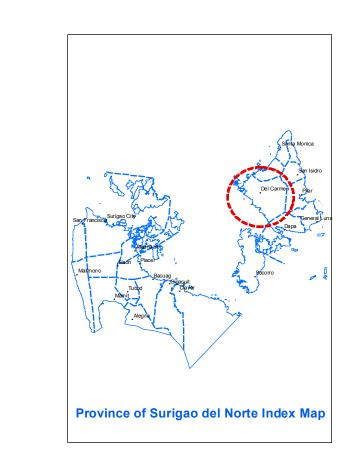
- VERY HIGH
 Areas usually with steep to very steep slopes and underlain by
 weak materials. Recent landslides, escarpments and tension
 cracks are present. Human initiated effects could be an
 aggravating factor.
- HIGH

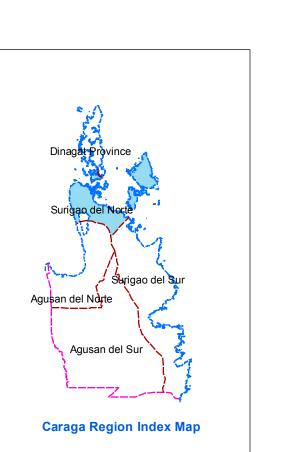
 Areas usually with steep to very steep slopes and underlain by weak materials. Areas with numerous old and inactive landslides.
- MODERATE
 Areas with moderately steep slopes. Soil creep and other indications for possible landside occurrence are present.
- LOW
 Gently sloping areas with no identified landslides. ACCUMULATION ZONE

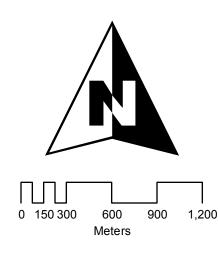
 Areas that could be affected by landslide debris.
- VERY HIGH

 Areas likely to experience flood heights of greater than 2 meters and/or flood duration of more than 3 days. These areas are immediately flooded during heavy rains of several hours; include landforms of topographic lows such as active river channels, abandoned river channels and area along river banks; also prone to flashfloods
- Areas likely to experience flood heights of 1.0 to 2.0 meters and/or flood duration of more than 3 days. These areas are immediately flooded during heavy rains of several hours; include landforms of topographic lows such as active river channels, abandoned river channels and area along river banks; also prone to flashfloods.
- MODERATE
 Areas likely to experience flood heights between 0.5 and 1 meters and/or flood duration of 1 to 3 days. These areas are subject to widespread inundation during prolonged and extensive heavy rainfall or extreme weather condition. Fluvial terraces, alluvial fans, and infilled valleys are areas moderately subjected to flooding.
- LOW
 Areas likely to experience flood heights of 0.5 meter or less and/or flood duration of less than 1 day. These areas include low hills and gentle slopes. They also have sparse to moderate drainage density.









1:25,000 GCS - Luzon 1911