

FLOOD SUSCEPTIBILITY MAP

MUNICIPALITY OF MALIMONO

Province of Surigao del Norte

(10k Baseline Data)

LEGEND:

Municipality

BarangayPurok

SchoolHealth Facility

Regional Boundary

Provincial Boundary

Municipal Boundary
Shoreline

River & CreekRoad Network

Mangrov
Swamp

Scouring
FLOOD SUSCEPTIBILITY

Very High
High

LANDSLIDE

VERY HIGH
Areas usually with steep to very steep slopes and underlain by
weak materials. Recent landslides, escarpments and tension
cracks are present. Human initiated effects could be an
aggravating factor.

HIGH
Areas usually with steep to very steep slopes and underlain by weak materials. Areas with numerous old and inactive landslides.

MODERATE
Areas with moderately steep slopes. Soil creep and other indications for possible landside occurrence are present.

LOW
Gently sloping areas with no identified landslides.

ACCUMULATION ZONE
Areas that could be affected by landslide debris.

FLOOD

VERY HIGH
Areas likely to experience flood heights of greater than 2 meters and/or flood duration of more than 3 days. These areas are immediately flooded during heavy rains of several hours; include landforms of topographic lows such as active river channels, abandoned river channels and area along river banks; also prone to flashfloods.

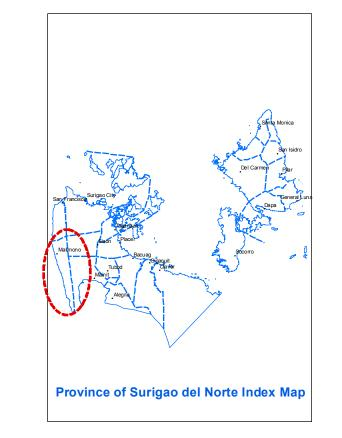
Areas likely to experience flood heights of 1.0 to 2.0 meters and/or flood duration of more than 3 days. These areas are immediately flooded during heavy rains of several hours; include landforms of topographic lows such as active river channels, abandoned river channels and area along river banks; also prone to flashfloods.

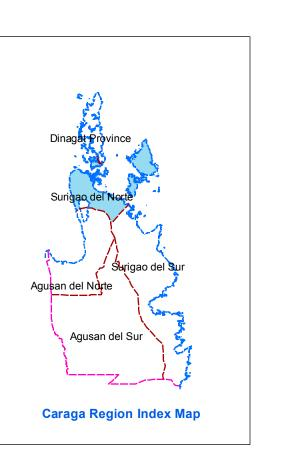
MODERATE

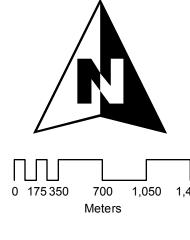
MODERATE
Areas likely to experience flood heights between 0.5 and 1 meters and/or flood duration of 1 to 3 days. These areas are subject to widespread inundation during prolonged and extensive heavy rainfall or extreme weather condition. Fluvial terraces, alluvial fans, and infilled valleys are areas moderately subjected to flooding.

LOW
Areas likely to experience flood heights of 0.5 meter or less and/or flood duration of less than 1 day. These areas include low hills and gentle slopes. They also have sparse to moderate drainage density.









1:30,000 GCS - Luzon 1911