

## FLOOD SUSCEPTIBILITY MAP

## **MUNICIPALITY OF DEL CARMEN**

Province of Surigao del Norte

(10k Baseline Data)

## **LEGEND**:

- Municipality
- Barangay
- ² School
- Daycare Center
- Health FacilityProposed Evacuation
- Regional Boundary
- / Provincial Boundary
- Municipal Boundary
- Shoreline
  River & Creek
- Road NetworkLake & Pond
- Mangrove
- Swamp
- FLOOD SUSCEPTIBILITY
- High Modera

- LANDSLIDE
- VERY HIGH
  Areas usually with steep to very steep slopes and underlain by
  weak materials. Recent landslides, escarpments and tension
  cracks are present. Human initiated effects could be an
  aggravating factor.
- HIGH
  Areas usually with steep to very steep slopes and underlain by weak materials. Areas with numerous old and inactive landslides.
- MODERATE
  Areas with moderately steep slopes. Soil creep and other indications for possible landside occurrence are present.

  LOW
- LOW
  Gently sloping areas with no identified landslides.

  ACCUMULATION ZONE
  Areas that could be affected by landslide debris.
- FLOOD
- VERY HIGH

  Areas likely to experience flood heights of greater than 2 meters and/or flood duration of more than 3 days. These areas are immediately flooded during heavy rains of several hours; include landforms of topographic lows such as active river channels, abandoned river channels and area along river banks; also prone to flashfloods
- landforms of topographic lows such as active river chann abandoned river channels and area along river banks; also proto flashfloods.

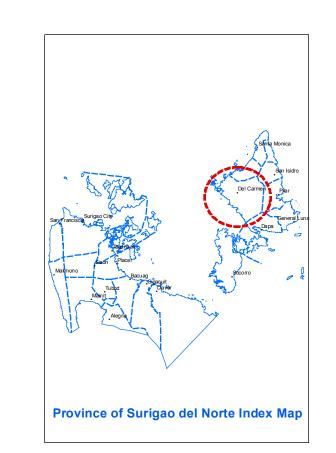
  HIGH

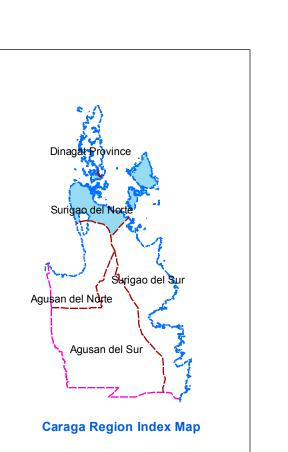
  Areas likely to experience flood heights of 1.0 to 2.0 meters an
- Areas likely to experience flood heights of 1.0 to 2.0 meters and/or flood duration of more than 3 days. These areas are immediately flooded during heavy rains of several hours; include landforms of topographic lows such as active river channels, abandoned river channels and area along river banks; also prone to flashfloods.

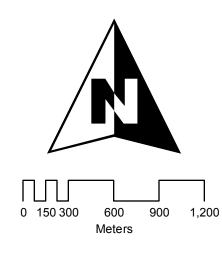
  MODERATE

  Areas likely to experience flood heights between 0.5 and 1 meters and/or flood duration of 1 to 3 days. These areas are subject to widespread inundation during prolonged and extensive heavy rainfall or extreme weather condition. Fluvial terraces, alluvial fans, and infilled valleys are areas moderately subjected to flooding.
- LOW
  Areas likely to experience flood heights of 0.5 meter or less and/or flood duration of less than 1 day. These areas include low hills and gentle slopes. They also have sparse to moderate drainage density.









1:25,000 GCS - Luzon 1911