

LANDSLIDE SUSCEPTIBILITY MAP

MUNICIPALITY OF STA. JOSEFA

Province of Agusan del Sur (10k Baseline Data)

LEGEND:

- Municipality
- Purok
- School
- Health FacilityProposed Relocation
- / Regional Boundary
- Provincial Boundary
- / Municipal Boundary
- Shoreline
- River & Creek
- Road NetworkAccumulation Zone
- Scarp & Tension Crack

LANDSLIDE SUSCEPTIBILITY

- Very High
- High
- Low



VERY HIGH
Areas usually with steep to very steep slopes and underlain by
weak materials. Recent landslides, escarpments and tension
cracks are present. Human initiated effects could be an
aggravating factor.

HIGH
Areas usually with steep to very steep slopes and underlain by weak materials. Areas with numerous old and inactive landslides.

MODERATE
Areas with moderately steep slopes. Soil creep and other indications for possible landside occurrence are present.

indications for possible landside occurrence are present.

LOW

Gently sloping areas with no identified landslides.

ACCUMULATION ZONE

Areas that could be affected by landslide debris.

VERY HIGH
Areas likely to experience flood heights of greater than 2 meters and/or flood duration of more than 3 days. These areas are immediately flooded during heavy rains of several hours; include landforms of topographic lows such as active river channels, abandoned river channels and area along river banks; also prone to flashfloods.

abandoned river channels and area along river banks; also prone to flashfloods.

HIGH

Areas likely to experience flood heights of 1.0 to 2.0 meters and/or flood duration of more than 3 days. These areas are immediately flooded during heavy rains of several hours; include landforms of topographic lows such as active river channels, abandoned river channels and area along river banks; also prone to flashfloods.

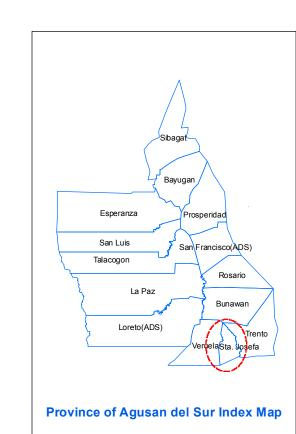
flooded during heavy rains of several hours; include landforms of topographic lows such as active river channels, abandoned river channels and area along river banks; also prone to flashfloods.

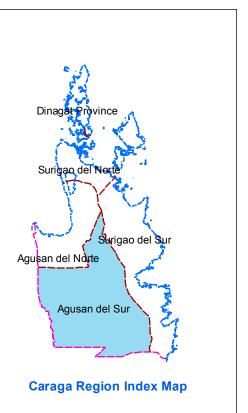
MODERATE

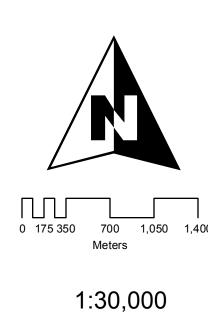
Areas likely to experience flood heights between 0.5 and 1 meters and/or flood duration of 1 to 3 days. These areas are subject to widespread inundation during prolonged and extensive heavy rainfall or extreme weather condition. Fluvial terraces, alluvial fans, and infilled valleys are areas moderately subjected to flooding.

LOW
Areas likely to experience flood heights of 0.5 meter or less and/or flood duration of less than 1 day. These areas include low hills and gentle slopes. They also have sparse to moderate drainage density.









GCS - Luzon 1911